### HISTORIC ASPECTS OF CREBILLY FARM

Prepared by the Westtown Twp. Historical Commission for the Westtown Twp. Planning Commission December 2016

### BATTLE OF BRANDWINE SEPT. 11, 1777

- LARGEST LAND BATTLE OF THE REVOLUTION; 30,000 SOLDIERS
  PARTICIPATED
- ONLY BATTLE WHERE COMMANDERS OF BOTH NATION'S ARMIES WERE IN SIGHT OF EACH OTHER
- CONTINENTALS PROVED THEY HAD COURAGE TO STAND UP TO BEST BRITISH TROOPS
- WASHINGTON LEARNED VALUABLE LESSONS ABOUT RECONNAISANCE, INTELLIGENCE GATHERING AND USE OF CAVALRY
- BRITISH LEARNED THEY COULD OCCUPY PIECES OF GROUND BUT COULD
  NOT EASILY CAPTURE OR DESTROY THE CONTINENTAL FORCES

# BRITISH FLANK ATTACK DECISIVE

- HOWE AND CORNWALLIS MARCH 9,000 MEN AROUND WASHINGTON'S RIGHT FLANK.
- MARCH IS NOT DETECTED IN TIME; CONTINENTALS FORCED TO RAPIDLY SHIFT FORCES.
- AT 4PM, HOWE ATTACKS FROM OSBORNE HILL IN A LINE EXTENDING 1,500 FEET EAST OF BIRMINGHAM ROAD.
- HESSIAN JAEGERS, NUMBERING ABOUT 300, UNDER COL. LUDWIG VON WURMB, ARE ON THE EXTREME LEFT FLANK AS THE ATTACK MOVES FORWARD.




### Lt. Col. Colonel Ludwig von Wurmb

Commanded the Hessian Jaegers, led by Captain Johann Ewald, who advanced against Continental skirmishers posted near present intersection of W. Street Rd. and S.New St.

## COL. VON WURMB'S BATTLE REPORT

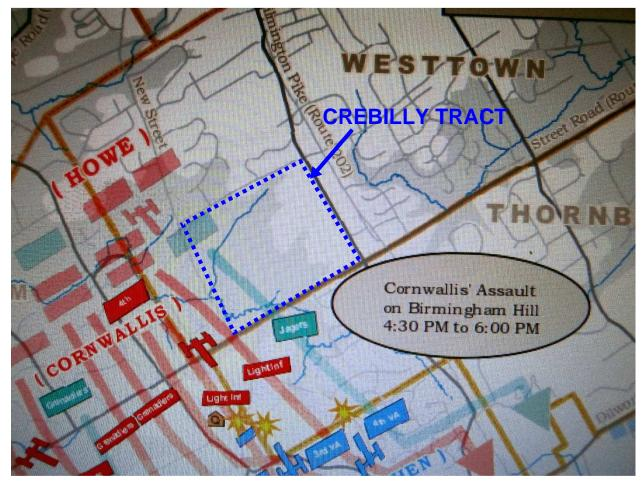
 "I SAW THAT THE ENEMY WANTED TO FORM FOR US ON A BARE HILL, SO I HAD THEM GREETED BY OUR TWO AMUSETTES, AND THIS WAS THE BEGINNING OF GENERAL HOWE'S (PARTICIPATION). WE DROVE THE ENEMY FROM THIS HILL AND THEY POSITIONED THEMSELVES IN A WOOD FROM WHICH WE DISLODGED THEM AND THEN A SECOND WOODS WHERE WE FOUND OURSELVES 150 PACES FROM THEIR LINE WHICH WAS ON A HEIGHT IN THE WOODS AND WE WERE AT THE BOTTOM ALSO IN A WOODS, BETWEEN US WAS AN OPEN FIELD."

Journal of the Johannes Schwalm Historical Assoc., Inc.



Hessian soldier firing an amusette (light cannon mounted on a swivel that could fire a large ball) at Battle of Brandywine.

Painting by Pamela Patrick White



#### Map showing Jaeger advance across portion of today's Crebilly Tract (along east side of S. New St.)

Source: Western Heritage Mapping, under sponsorship of National Park Service and American Battlefield Protection Program.



### **WESTTOWN INN**

PRESENT STRUCTURE WAS BUILT IN 1823, REPLACING A LOG TAVERN BUILT IN 1803

# WESTTOWN INN'S COLORFUL HISTORY

- TWO STORY STRUCTURE OF SERPENTINE (GREEN HUED) STONE QUARRIED A HALF MILE TO THE WEST
- THE INN WAS A POPULAR STOPPING PLACE FOR DROVERS DRIVING STOCK TO THE MARKETS IN PHILA. AND WILMINGTON.
- IT WAS THE ANCHOR STRUCTURE OF DARLINGTON'S CORNER, THE ONLY REAL VILLAGE THAT WESTTOWN EVER HAD.
- IN ADDITION TO THE WESTTOWN INN, THERE WAS A BLACKSMITH SHOP, A WHEELWRIGHT SHOP, THE THORNBURY POST OFFICE, A GENERAL STORE, A MANUFACTURER OF AGRICULTURAL IMPLEMENTS, A BARBER, AND SEVERAL RESIDENCES.
- THE INN WAS THE SCENE OF POLITICAL RALLIES, BEING OWNED BY A WHIG PARTY SUPPORTER OF HENRY CLAY AND, LATER, ABRAHAM LINCOLN

## THE INN TODAY


- THE INN WAS CONVERTED TO A PRIVATE RESIDENCE IN 1908.
- THE INTERIOR HAS BEEN MODERNIZED THROUGHOUT THE YEARS BUT THE EXTERIOR REMAINS MUCH AS IT LOOKED WHEN IT WAS BUILT.
- IN SEPT. 2015, THE PENNSYLVANIA HISTORICAL AND MUSEUM COMMISSION – IN A LETTER TO PENNDOT – STATED:

"WESTTOWN INN IS ELIGIBLE FOR LISTING IN THE NATIONAL REGISTER OF HISTORIC PLACES, UNDER CRITERION C IN THE AREA OF ARCHITECTURE. THE PROPERTY IS LOCALLY SIGNIFICANT AS AN IMPORTANT EXAMPLE OF CHESTER COUNTY COLONIAL-ERA STYLE AND THE REGIONAL USE OF SERPENTINE STONE, AND IT RETAINS INTEGRITY SUFFICIENT TO REFLECT THE PERIOD OF SIGNIFICANCE, THE C. 1823 CONSTRUCTION."



### 1129 S. NEW ST

SERPENTINE STONE HOUSE, DATE STONE FOR 1803. MUCH OF THE ORIGINAL FLOOR PLAN IS BELIEVED TO BE INTACT AS ARE EXTERIOR FAÇADE AND CHIMNEYS.




#### **19 W. STREET ROAD**

TWO STORY FRAME HOUSE. STRUCTURE APPEARS AT THIS LOCATION IN 1873 WITMER ATLAS AS "JOSEPH BRINTON'S STORE." A 1883 MAP INDICATES A WHEELWRIGHT SHOP ALSO AT THIS LOCATION. CURRENTLY UNOCCUPIED.




#### **TENANT HOUSE, WILMINGTON PIKE**

TWO STORY FRAME HOUSE, STONE OUTBUILDING. 1873 WITMER ATLAS SHOWS A STRUCTURE HERE, OWNED BY M. BRANNON. CURRENTLY UNOCCUPIED.



#### BARN BY POND ALONG STREET ROAD

1883 BREOUS ATLAS SHOWS A BARN AND OTHER STRUCTURES ON THE JOHN MCCLURE PROPERTY AT THIS LOCATION.



### SPRINGHOUSE/CHAPEL

SPRINGHOUSE SHOWS AT THIS LOCATION IN 1883 BREOUS ATLAS. SPRINGHOUSE ROOF WAS DESTROYED BY A FALLEN TREE IN 2005 AND REBUILT AS A PRIVATE CHAPEL. WEDDINGS AND FUNERAL HAVE BEEN HELD HERE IN RECENT YEARS.



### **OTHER STRUCTURES**

THERE ARE SEVERAL OTHER STRUCTURES, VISIBLE FROM PLEASANT GROVE ROAD, FOR WHICH HISTORICAL INFORMATION HAS NOT BEEN GATHERED. THE 1873 WITMER ATLAS SHOWS A NUMBER OF STRUCTURES AT THIS LOCATION ON THE DAVID MCCLURE FARM.